

# DRIVEWAY PERMIT APPLICATION PROCESSING INSTRUCTIONS

## **Preparation of Application Package**

- 1. Type or neatly print all information in blanks on attached DRIVEWAY PERMIT APPLICATION form.
- Prepare a site plan that is neat, legible, fully dimensioned and inclusive of all site conditions and nearby obstructions (Utility Poles, Fire Hydrants, Mailboxes, Fences, Gates, Speed Lumps, etc). See Site Plan Requirements page in this package.
- 3. Prepare a Traffic Control Plan showing the traffic control measures that will be put in place during construction. A sample/template is included which may be used if applicable, and if filled out for the specific site.
- Provide proof of liability insurance as directed by attached "REQUIREMENTS FOR CERTIFICATES OF INSURANCE" or for more information contact the City of Sacramento, Risk Management Office at (916) 808-5556. Insurance requirements and a sample of insurance are available at the end of this document.

### **Submittal Requirements**

- □ Completed "Driveway Permit Application" form
- □ Site Plan 8 1/2" x 11" Minimum Page Size. Full size plan sheets printed on letter sizes pages are not considered legible and must be printed on 11" x 17" pages at a minimum.
- □ Traffic Control Plan 11" x 17" page size (minimum).
- □ Proof of insurance (ACCORD & ADDITIONAL INSURED ENDORSEMENT)
- □ Application Fee: <u>Fee</u> <u>Width of Driveway</u>

\$250	23' and Below
\$325	24' to 35'
\$400	36' to 45'
\$175	Unimproved / Asphalt Concrete

Note: If submitting via email, the fee will be invoiced once the application package has been intaken.

### **Submittal Instructions**

Electronic Submittal: Email the submittal documents to DE@cityofsacramento.org

Physical application packages can be submitted at our Development Engineering Public Counter located at the following address. During COVID-19 the counter may have limited hours or be by appointment only. Please see: <u>Public Counter Hours and Contact Info</u> for more information.

Development Engineering

300 Richards Blvd, 3rd Floor

Sacramento, CA 95811

Please do not mail in applications. If incomplete, they will be mailed back.

## Work may begin only AFTER the City has issued the building or driveway/encroachment permit. INCOMPLETE APPLICATIONS WILL NOT BE ACCEPTED AND WILL BE RETURNED.



Phone: 916-808-8300

eCAPS	#

# DRIVEWAY PERMIT APPLICATION

	Permit	#
DR\	/	

DATE:

	NAME / POINT OF CONTACT	PHONE	EMAIL			
о						
W N E	BUSINESS NAME (IF APPLICABLE)					
R	MAILING STREET ADDRESS			СІТҮ	STATE	ZIP

с	BUSINESS NAME				LICENSE	NO.
ŏ						
N						
т	MAILING STREET ADDRESS			CITY	STATE	ZIP
R						
A						
С		DUANE				
Т	CONTRACTOR POINT OF CONTACT	PHONE	EMAIL			
0						
R						

	SITE ADDRESS		CONSTRUCTION START DATE (APPROXIMATE)	DURATION (DAYS)	COMPLETION DATE
	DRIVEWAY WIDTH		STREET NAME (STREET THAT DRIVEWAY CONNEC	CTS TO)	
s	FEET WIDE	ON			
т Е	FEET WIDE	ON			
	FEET WIDE	ON			
	FEET WIDE	ON			

## RELATED BUILDING / PW PERMITS: \_\_\_\_\_

### OWNER'S SIGNATURE: \_\_\_\_\_

By signing this application, Owner agrees to comply with the requirements of Sacramento City Code Chapter 12.12. The Code can be found at: <u>http://www.gcode.us/codes/sacramento/</u>.

### **GRANT OF PERMIT:**

It is agreed that the driveway(s) shall be constructed in a expedient manner and in strict conformance with the City's driveway standards, Standard Construction Specifications, special instructions of the driveway inspector, and the plans approved by City Transportation Engineer. It is further agreed that the curb section will be restored to original condition by the property owner if and when a driveway becomes unnecessary due to land use changes or this permit is revoked for any reason.

In the event of failure by the property owner to abide by the terms of this agreement, the City may proceed with corrections or restoration of the curb section and the work done shall be charged against the owner and a lien shall be placed on the property.

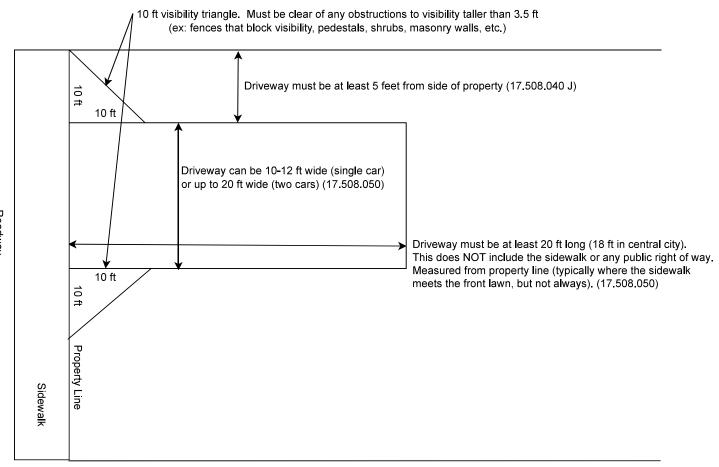
This permit and all of its attachments shall be remain available at the job site until final driveway inspection.

Removal or alteration of any part of this Permit renders the entire Permit null and void. Any errors and/or omissions on the plan or application are the responsibility of the applicant as are any and all costs incurred due to such omissions.

No deviations from or changes in the plans will be permitted without written permission from the City Transportation Engineer.

	STAFF USE ONLY		
PERMIT DEPOSIT \$	CITY APPROVER	RECEIVED DATE	APPROVED DATE

## **RESIDENTIAL DRIVEWAYS - COMMON QUESTIONS**



#### When is a Permit Needed?

No Permit - Driveway that abuts rolled (mountable) curb or an alleyway. However, the driveway must still meet Code Requirements. Driveway Permit - For a new or modified driveway that will need an inlet (does not abut rolled curb) Encroachment Permit - Reconstructing an existing driveway inlet but NOT changing its width (Ex: Repairing a cracked driveway)

#### Other Prohibitions (Less Common)

Cannot install a driveway to service a vacant lot - 17.508.040 A

Cannot install a driveway within the radius of an intersection - 17 508.040 B

Cannot install a driveway within 10 feet of a pedestrian ramp - 17.508.040 E

Cannot install a driveway at a location where it would create a hazard - 17.508.040 M

Cannot install a driveway that backs onto a non-local street (typically a street is non-local if it has stripe markings) - 17.508.070 A

#### City Trees

If there are any city trees near the driveway, the plans must show how big the tree is (Trunk diameter or circumference) and how far away the tree is from the proposed driveway.

#### Fire Hydrants, Utility Poles, and other obstructions

If there are any fire hydrants, utility poles, or other obstructions near the driveway, they typically need to be at least 5 ft away from the edge of the proposed driveway so that vehicles backing out do not accidentally hit them. Show them on the plans and show how far away they are from the proposed driveway.

#### Secondary Driveways

Secondary driveways are typically only supported for lots that either:

- 1. Are of a substantial enough size to warrant a secondary driveway (Example: A 1/2 acre lot).
- 2. The driveway will service an additional dwelling unit (secondary residence) on the lot.

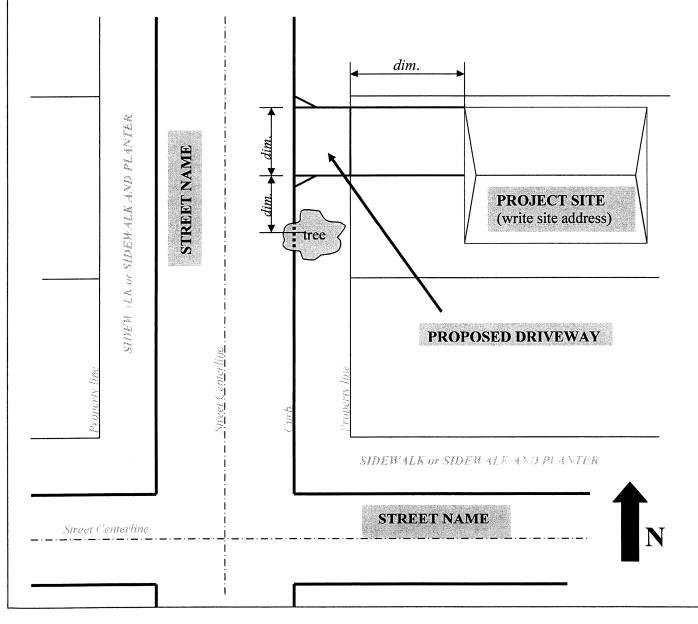
#### Gated Driveways

Any gates must be set back 20' from the property line. This is to allow vehicles to pull into the driveway fully before the pedestrian exits the vehicle to manually operate the gate. - 17.508.070 D

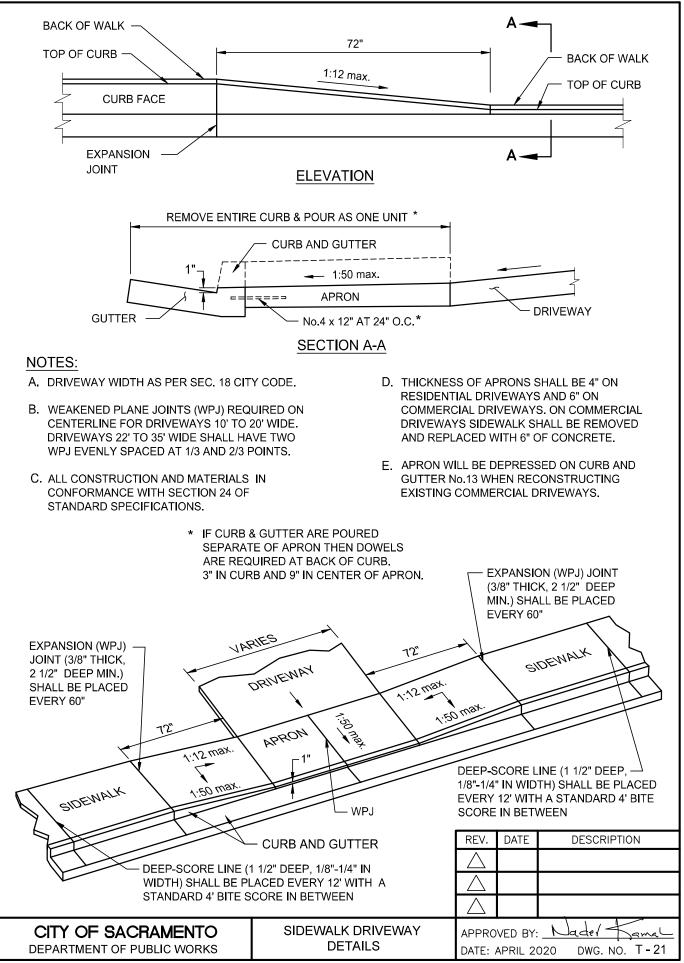
If a gate is desired within the first 20' of the driveway (such as right at its entrance), then a Driveway Variance is required. However, the variance will require that the gate be fully automated and remote controlled.

## Site Plan Requirements (Driveway):

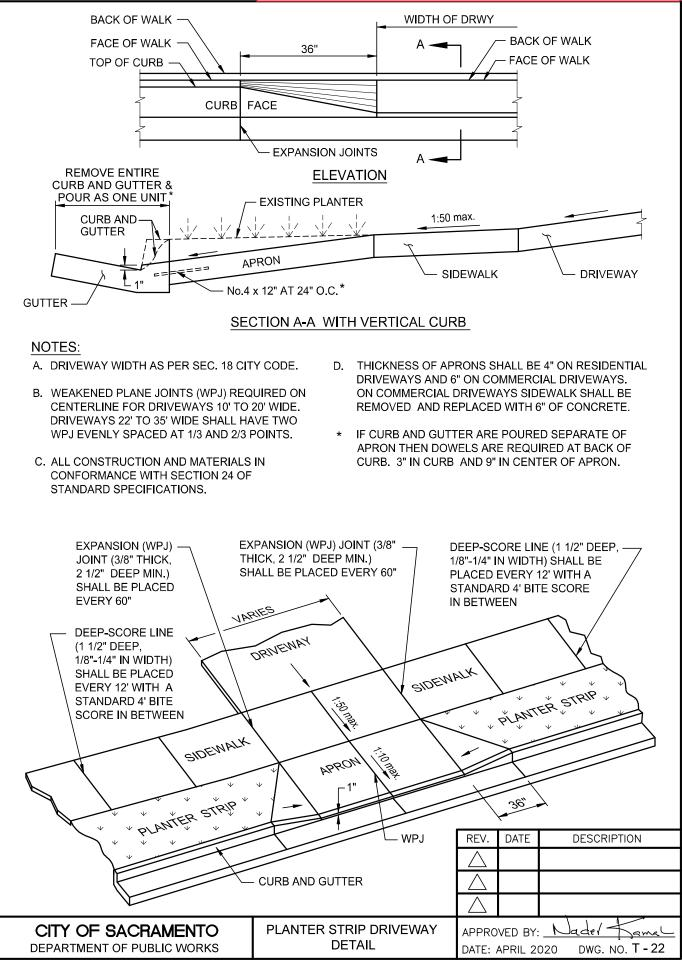
- North Arrow
- Dimension (*dim*.) of work
- Street Name (nearest cross street)
- Show Project Site (indicate address)
- Show features that might be impacted by construction activities, such as operation of equipment, utility installation, material storage, excavation, etc. show distance from the work site:
  - > Fire Hydrant
  - ➢ Gates/Fences
  - Driveway Location/ramps/curb&gutter/sidewalk/planter
  - > Utility Pole
  - Street Light
  - Parking Meters
  - Street Trees (indicate if to be pruned or removed)
  - $\triangleright$  Other structures that may affect the proposed work



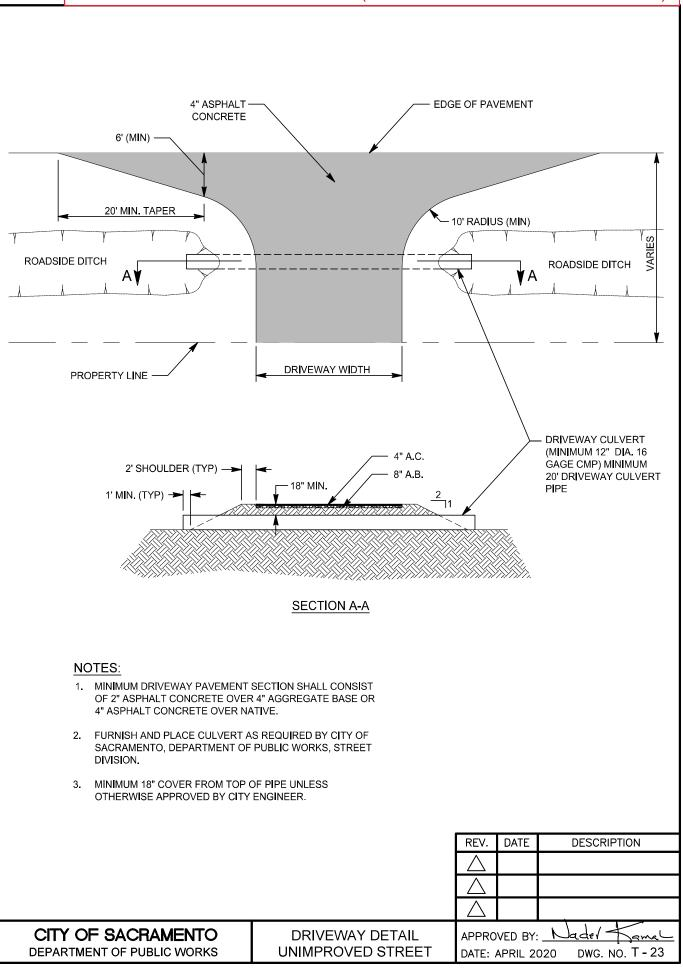
## DETAIL T-21 - DRIVEWAY ABUTS VERTICAL CURB (NO LANDSCAPE STRIP)



## DETAIL T-22 - DRIVEWAY CROSSING LANDSCAPE STRIP



## DETAIL T-23 - UNIMPROVED DRIVEWAY (NO CURB / GUTTER / SIDEWALK EXISTS)



							Minim per Le								
Posted Speed	Formula	Buffer Space		10' Offs			11' Offs			12' Offse	et		mum Spacing	Sign Spacing	LIDG (Ft)
			L	½ L	1/3 L	L	½ L	1/3 L	L	½ L	1/3 L		Taper	1	
			Merge	Shift	Shoulder	Merge	Shift	Shoulder	Merge	Shift	Shoulder	Long.	& LIDG		
25		155'	104'	52'	35'	115'	57'	38'	125'	63'	42'	25'	13'	100' To 200'	94'
30	$L = WS^2$	200'	150'	75'	50'	165'	83'	55'	180'	90'	60'	30'	15'	120' To 250'	113'
35	$L = \frac{VVS}{60}$	250'	204'	102'	68'	225'	112'	75'	245'	123'	82'	35'	18'	140' To 280'	131'
40	00	305'	267'	133'	89'	293'	147'	98'	320'	160'	107'	40'	20'	160' To 320'	150'
45		360'	450'	225'	150'	495'	248'	165'	540'	270'	180'	45'	23'	360' To 540'	169'
50		425'	500'	250'	167'	550'	275'	183'	600'	300'	200'	50'	25'	400' To 600'	197'
55		495'	550'	275'	183'	605'	303'	202'	660'	330'	220'	50'	28'	440' To 660'	210'
60	L = WS	570'	600'	300'	200'	660'	330'	220'	720'	360'	240'	50'	30'	480' To 720'	225'
65		645'	650'	325'	217'	715'	358'	238'	780'	390'	260'	50'	33'	520' To 700'	244'
70		730'	700'	350'	233'	770'	385'	257'	840'	420'	280'	50'	35'	560' To 820'	263'

# 1

Both are based on:

1.) 85th % or if not available, then use

2.) Posted Speed Limit (PSL)

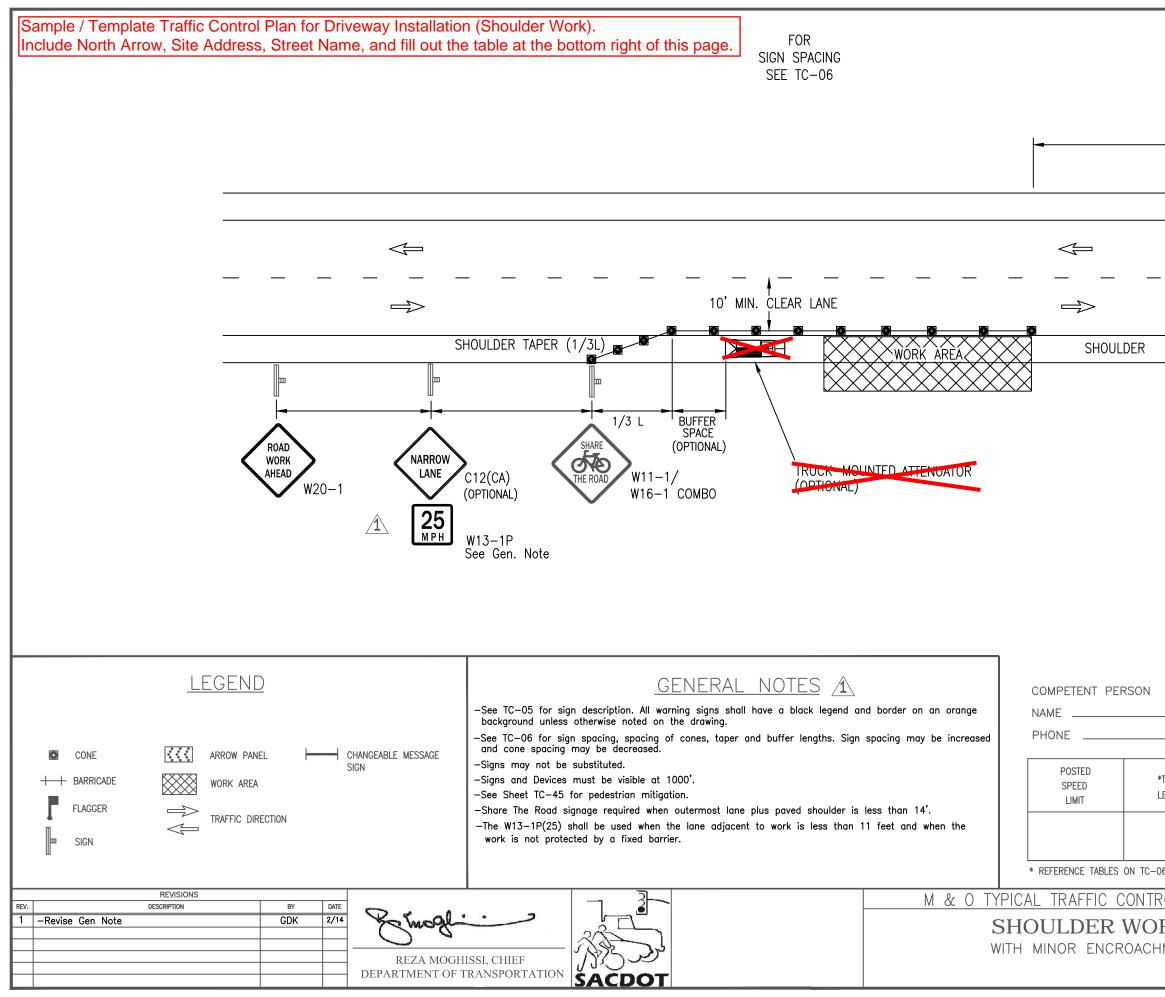
L = Taper Length

S = Speed

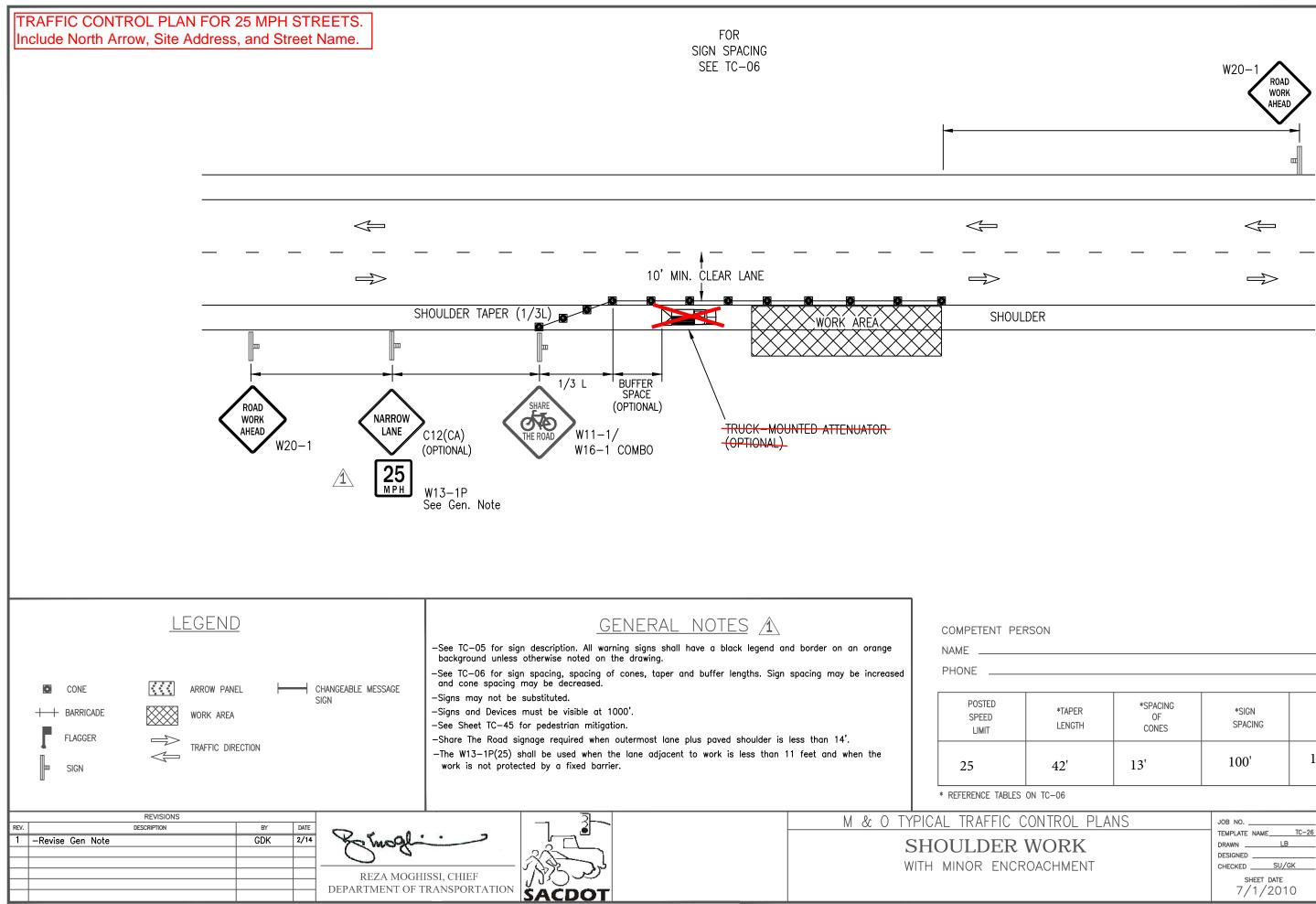
W = Width (Offset from path of travel) LIDG = Lateral Intrusion Deterrence Gap (Ref: Ontario Traffic Manual -Book 7)

\* Cones shown on templates are illustration purposes only. Exact number of cones required shall be based on cone spacing, taper lengths, actual field conditions, etc...

REVISIONS    REV.  DESCRIPTION  BY  DATE		M & O TYPICAL TRAFFIC CONTROL PLANS	JOB NO TEMPLATE NAMETC-06	SCALE HOR: N/A
1  -Delete Low/High Spd / Add LIDG /  GDK  2/14    Revise Sign Spacing	Strog 2	DEVICE SPACING TABLE	TEMPLATE  NAME  10-00    DRAWN   LB     DESIGNED	VER: N/A SHEET
	REZA MOGHISSI, CHIEF	SIGN SPACING, TAPER LENGTH AND CONE SPACING TABLE	CHECKED <u>SU/GK</u> SHEET DATE	1C-06
	DEPARTMENT OF TRANSPORTATION SACDOT		7/1/2010	OF 50 SHEETS



		W20-1 ROAL WORH AHEAI	
*TAPER LENGTH	*SPACING OF CONES	*SIGN SPACING	*BUFFER LENGTH
06 ROL PLAI RK IMENT		JOB NO TEMPLATE NAME DRAWNLE DESIGNED CHECKED SHEET DATE 7/1/201	як <u></u> ТС-26



42'	13'	100'	155'			
-06						
ROL PLANS		JOB NO TEMPLATE NAME	TC-26	SCALE HOR: N/A VER: N/A	:	
DRK HMENT		DESIGNED	CHECKED SU/GK			

\*BUFFER

LENGTH



## ENCROACHMENTS & DRIVEWAY PERMITS REQUIREMENTS FOR CERTIFICATES OF INSURANCE

- The City of Sacramento requires all certificates of insurance to be submitted on a standard Accord form or on the insurance company's letterhead. The City does not accept declaration pages. The certificate of insurance must be signed by a legitimate agent.
- The amount of insurance must meet the minimum limits of liability coverage, <u>General Liability</u> - <u>\$500,000 Combined Single Limit</u>, set forth in Resolution 81.845.
- 3) The City of Sacramento must be listed as a certificate holder.
- 4) "The City of Sacramento, its officials, agents, employees & volunteers" must be named additional insured with respects to general liability. An additional insured endorsement <u>must</u> accompany the certificate of insurance.
- 5) The insurance company must have an A.M Best Guide rating of A-VII or better.
- 6) The City of Sacramento requires a valid policy number to be provided by an insurance company that meets the requirements listed above. The City does not accept "binder numbers", "pending", "TBD", "to follow", "to be announced".
- The City requires a 30 day written notice of cancellation to be designated on the certificate of insurance.
- 8) The issue date must be provided on the certificate of insurance as well as the policy's effective and expiration dates.
- 9) For businesses, the company name <u>must be listed</u>. (For example, Smith's Construction <u>or</u> John Smith, Doing Business As Smith's Construction)

If you have any questions on the above, please contact the Risk Management Office at (916) 808-5556.

05/22/07 ml

915 "I" Street, 4th Floor • Sacramento, CA 95814-2604 • Phone 916.808.5278 • Fax 916.808-5160

www.cityofsacramento.org

An Equal Opportunity Employer

2-15



# EXAMPLE: ACORD FORM CERTIFICATE OF LIABILITY INSURANCE

Page 1 of 2

DATE (MM/DD/YYYY)

THIS CERTIFICATE IS ISSUED AS A MATTER OF INF CERTIFICATE DOES NOT AFFIRMATIVELY OR NEGA BELOW. THIS CERTIFICATE OF INSURANCE DOES REPRESENTATIVE OR PRODUCER, AND THE CERTIFIC	TIVELY AMEND, EXTEND NOT CONSTITUTE A CON	OR ALTER THE CO	VERAGE AFFORDED B	Y THE POLICIES
IMPORTANT: If the certificate holder is an ADDITIONA If SUBROGATION IS WAIVED, subject to the terms an this certificate does not confer rights to the certificate	d conditions of the policy,	certain policies may		아직 수 사람은 명이야지, 여행 지막에서 한 야당하였어?
PRODUCER	CONTACT NAME:	(*****)** <b>(</b> **/	A	
	PHONE		FAX (A/C, No):	
	(A/C, No, E) E-MAIL	x().	[EIC, NO].	
	ADDRESS:			
and the second sec		INSURER(S) AFFOR	KDING COVERAGE	NAIC#
NSURED	INSURER A			
	INSURER B	n.		
	INSURER C	200		
	INSURER D			
	INSURER E			
OVERAGES CERTIFICATE NUM	INSURER F	1	REVISION NUMBER:	
THIS IS TO CERTIFY THAT THE POLICIES OF INSURANCE INDICATED. NOTWITHSTANDING ANY REQUIREMENT, TEF CERTIFICATE MAY BE ISSUED OR MAY PERTAIN, THE INS EXCLUSIONS AND CONDITIONS OF SUCH POLICIES, LIMITS ISR TR TYPE OF INSURANCE ADDL SUBR INSD WYD	M OR CONDITION OF ANY C SURANCE AFFORDED BY TH SHOWN MAY HAVE BEEN REL	CONTRACT OR OTHER	DOCUMENT WITH RESPEC	O ALL THE TERMS,
TR TYPE OF INSURANCE INSURVO COMMERCIAL GENERAL LIABILITY	POLICI NUMBER (M			s 500,0
CLAIMS-MADE OCCUR			DAMAGE TO RENTED	s A
A XCU, Contractual Liab & Broad	V 11		PREMISES (Ea occurrence) MED EXP (Any one person)	s
Form Prop Damage Included Y N	00000001X 04	/01/20XX 04/01/20XX	PERSONAL & ADV INJURY	s
GEN'L AGGREGATE LIMIT APPLIES PER		1 -	GENERAL AGGREGATE	s
POLICY JECT LOC	11 100	1 1		s
			TRODUCTO-COMPTOR ASS	s
AUTOMOBILE LIABILITY		//	COMBINED SINGLE LIMIT	\$
	ust be active.		(Ea accident) BODILY INJURY (Per person)	s
OWNED SCHEDULED	idor be active.		BODILY INJURY (Per accident)	
HIRED AUTOS NON-OWNED	- AT 1		PROPERTY DAMAGE	s
AUTOS ONLY AUTOS ONLY			(Per accident) SIR	5
			EACH OCCURRENCE	S
CLAINGWADE			AGGREGATE	s
DED RETENTION S			PER OTH- STATUTE ER	S
AND EMPLOYERS' LIABILITY Y / N			and a support on property and	
ANYPROPRIETOR/PARTNER/EXECUTIVE OFFICER/MEMBER EXCLUDED?			E.L. EACH ACCIDENT	S
(Mandatory in NH) If yes, describe under DESCRIPTION OF OPERATIONS below			E.L. DISEASE - EA EMPLOYEE	S
DESCRIPTION OF OPERATIONS below		-	E.L. DISEASE - POLICY LIMIT	\$
		400	\$500,000 minir	num
			(Typically \$1 N	lillion)
ESCRIPTION OF OPERATIONS / LOCATIONS / VEHICLES (ACORD 101, Add	itional Remarks Schedule, may be at	tached if more space is requir	ed)	
CERTIFICATE HOLDER	CANCE	LLATION		
ity of Sacramento isk Management 15 I Street, 4th Floor	ertificate		ESCRIBED POLICIES BE CA EREOF, NOTICE WILL E Y PROVISIONS.	
acramento, CA 95814			ORD CORPORATION	

The ACORD name and logo are registered marks of ACORD

**EXAMPLE: ADDITIONAL INSURED ENDORSEMENT** 

Policy Number: 0000001X

THIS ENDORSEMENT CHANGES THE POLICY. PLEASE READ IT CAREFULLY.

Policy number matches Acord Form

# ADDITIONAL INSURED – OWNERS, LESSEES OR CONTRACTORS – SCHEDULED PERSON OR ORGANIZATION

This endorsement modifies insurance provided under the following:

COMMERCIAL GENERAL LIABILITY COVERAGE PART

### SCHEDULE

Name Of Additional Insured Person(s) Or Organization(s):	Location(s) Of Covered Operations
ALL PERSONS OR ORGANIZATIONS WITH WHOM YOU HAVE ENTERED INTO A WRITTEN CONTRACT OR AGREEMENT, PRIOR TO AN "OCCURRENCE" OR OFFENSE, TO PROVIDE ADDITIONAL INSURED STATUS	ALL LOCATIONS AS REQUIRED BY A WRITTEN CONTRACT OR AGREEMENT ENTERED INTO PRIOR TO AN "OCCURRENCE" OR OFFENSE

A. Section II – Who Is An Insured is amended to include as an additional insured the person(s) or organization(s) shown in the Schedule, but only with respect to liability for "bodily injury", "property damage" or "personal and advertising injury" caused, in whole or in part, by:

- 1. Your acts or omissions; or
- 2. The acts or omissions of those acting on your behalf;

in the performance of your ongoing operations for the additional insured(s) at the location(s) designated above. **B.** With respect to the insurance afforded to these additional insureds, the following additional exclusions apply:

This insurance does not apply to "bodily injury" or "property damage" occurring after:

 All work, including materials, parts or equipment furnished in connection with such work, on the project (other than service, maintenance or repairs) to be performed by or on behalf of the additional insured(s) at the location of the covered operations has been completed; or